

# Miami Valley Transportation Regional Profile

DATASET

A variety of sources have been used to compile the information in this profile. They include datasets from the U.S. Census TRANSPORTATION Bureau, the Ohio Department of Transportation, transit agencies in the Miami Valley Region, and MVRPC. MVRPC is designated as the Metropolitan Planning Organization (MPO) and is responsible for transportation planning in Greene, Miami, Montgomery Counties and parts of northern Warren County.

### Our 3+ County MPO Region includes Greene, Miami, Montgomery, and northern Warren

## 839,012 PEOPLE

442,000 JOBS 1,300 SQ. MI.



Our Region is served by an extensive network of roads, transit, bikeways, and pedestrian facilities, providing multi-faceted transportation options for better mobility, accessibility, and connectivity.







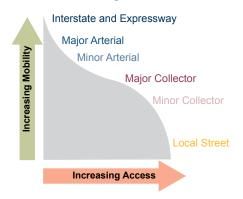






Source: INRIX (2013), 2006-2010 5-Year American Community Survey, and MVRPC

Roadways are classified based on the type of service they provide ranging from mobility to accessibility.





Congestion in the Region, while it causes some loss in both time and money, is better than similar areas nationwide.

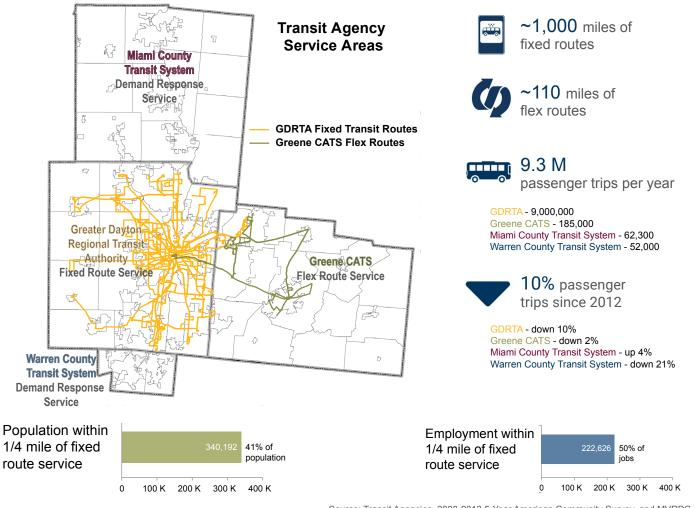


Yearly Delay per Auto Commuter compared to 29 HOURS in similar areas nationwide



Yearly Excess Fuel Consumed per Auto Commuter compared to 14 GALLONS in similar areas nationwide

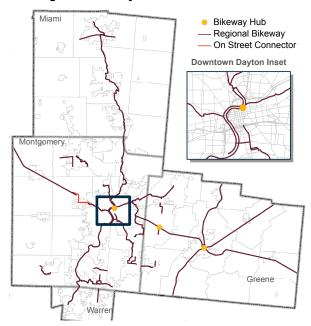
# Four transit agencies serve the Region providing a variety of public transportation services, and the Region has an extensive network of bikeways.



Source: Transit Agencies, 2008-2012 5-Year American Community Survey, and MVRPC

Our Region is home to the **nation's largest paved trail network**. The MPO bikeway system has **nearly 200 miles**, which connect local and national bike routes.

#### **Regional Bikeway Network**





27 LINK bikeshare stations



**100,000+** number of users in a year on most popular bikeway



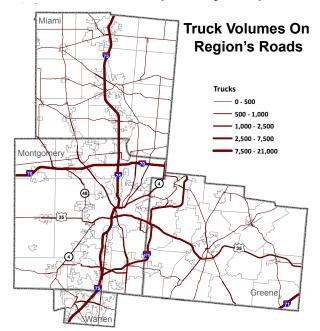
**30%** Population within 1/2 mile of a bikeway



**46%** Employment within 1/2 mile of a bikeway

#### Our Region relies heavily on both cars and trucks to move people and freight.

I-70 and I-75 are both major truck routes, carrying between 12,000-15,000 and 11,000-16,500 trucks per day, respectively.



Additional Regional Freight Facilities:



5 Airports



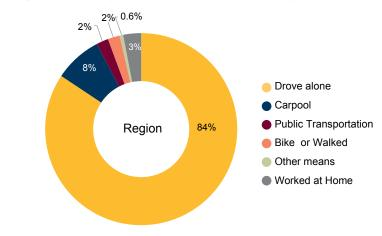
109 miles of railway



414 miles of pipeline

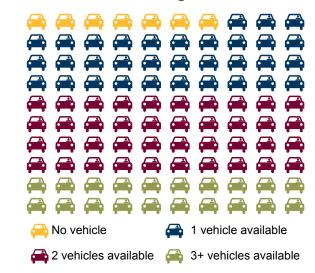
Source: MVRPC

Region mostly commutes to work by car.



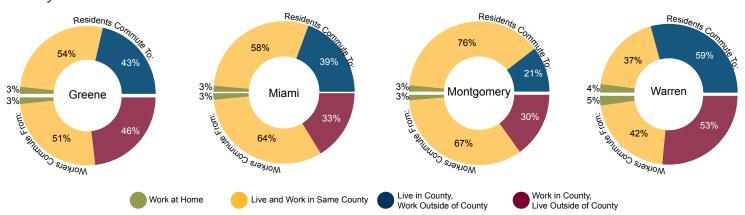
Source: 2006-2010 5-Year American Community Survey

Zero-car households represent **only 7%** of all households in the Region.



Source: 2008-2012 5-Year American Community Survey

For **every county except Warren**, over half of total workers both live and work in the same county.



Source: 2006-2010 5-Year American Community Survey

## Safety has been improving in the Miami Valley, with crashes declining 30% from 2004-2013.

The total number of crashes from 2011-2013 was **52,025**.



1 in 267 crashes were fatal



1 in 6 fatal crashes involved a bicycle or pedestrian



A crash occurs every 30 MINUTES

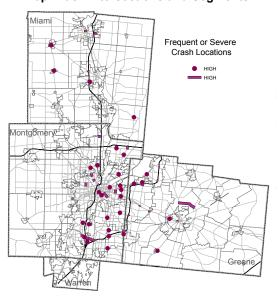


**2.2** Regional crash rate (2009-2013), compared to 1.8 in the U.S. and 2.6 Ohio

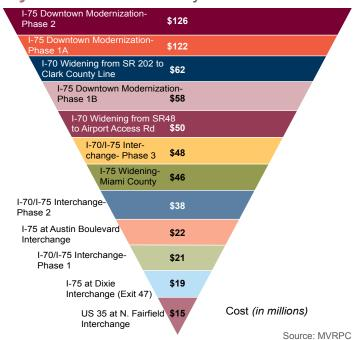
Note: The total crash rate is calculated using 2009-2013 5 year average for every 1 million vehicle miles traveled.

Source: 2011-2013 Ohio Department of Public Safety and MVRPC


#### **Top Crash Intersections and Segments**



# Completed Major Investment Projects by Cost in the last 15 years:



The Long Range Transportation Plan (LRTP) is a long-range (20+ year) strategy and capital improvement program developed to guide the effective investment of public funds in multimodal transportation facilities. Visit http://www.mvrpc.org/transportation/long-range-planning-lrtp to view the latest plan.





Transportation Improvement
Program (TIP) is a more detailed,
four-year transportation capital
improvement program. Specifically
outlined in the TIP are the Region's
highway, bikeway/pedestrian,
and transit improvements that
are financed using federal and/or
state funds. Visit www.mvrpc.org/
transportation/short-range-plantip to view the current report.

This profile is available at: http://www.mvrpc.org/regional-profiles. Contact us for your community's information.

Contact: Ami Parikh, AICP, Transportation Planner Miami Valley Regional Planning Commission 10 North Ludlow St., Suite 700 | Dayton, Ohio 45402-1855 email: aparikh@mvrpc.org t: 937.223.6323 | TTY/TDD: 800.750.0750 mvrpc.org